North Carolina State Emergency Operations Center



Hurricane FlorenceFriday 14, September 2018 – 0700





State EOC Schedule

Friday, September 14, 2018		
0700	Shift Brief	
1000	Executive Summary Published	
1130	Lunch	
1600	Executive Summary & Situation Report Published	
1600	Operational Planning Meeting	
1730	Dinner	
1900	Shift Brief	









Administrative Details

- Event Name:
 - 20180907 Hurricane Florence
- Reported Costs to Date: \$7,937,733
- Reminders:
 - Document all costs in Finance Board
 - Document all activities in Sig. Events Board
 - Update ESF/Situation Report Board





Incident Objectives

State EOC

- 1. Respond to resource requests and tasking within 30 minutes of assignment.
- 2. Be prepared to support county response activities.
- 3. Conduct an active public awareness campaign throughout the severe weather event.
- 4. Develop a plan for post-event impact assessment and recovery activities.
- 5. Monitor resource use and develop a demobilization plan for the release of resources as the situation allows.

Emergency Services

- 1. Coordinate with SERT partners to mobilize life safety resources when requested throughout event.
- 2. Maintain catalog of available state law enforcement mission packages to support local safety and security measures throughout the event.

RCC's

- 1. Support local government preparation, response, and recovery efforts for the duration of the event. Mission priorities are life saving, rescue, evacuation, life sustaining power generation and transportation and traffic control.
- 2. Review and validate assignment of mission requests received by RCC from the State EOC. Execute missions within prescribed timelines.
- 3. Track all RCC resources and expenditures.
- 4. Manage conference calls, produce branch tactical plan, situation reports and manage resources.

Business EOC

- 1. Maintain situational awareness of state and private sector partner status and actions throughout the event.
- 2. Process Re-Entry Certifications within 30 minutes throughout the event.







Incident Objectives

Communications

- 1. Efficiently manage statewide talkgroups for effective allocation in support of anticipated local, regional, and state level operations.
- 2. Proactively evaluate primary and auxiliary operational communications needs based on forecasted weather, anticipated communication degradations, and anticipated surges in operations.
- 3. Coordinate with SERT partners to quickly mobilize communication resources when requested throughout the event.

Infrastructure

- 1. Monitor and disseminate information to SERT partners and counties regarding power outages/disruptions/restorations and road closures throughout the event.
- 2. Coordinate with Risk Management to evaluate impacts to structures and disseminate relevant information to SERT partners and county officials throughout the event.

Risk Management

- 1. Develop and disseminate impact forecast and analysis products for impacted areas.
- 2. Monitor and maintain WebEOC for resource requests.

Logistics

- 1. Respond to resource requests and tasking within 30 minutes of assignment.
- 2. Provide equipment and commodities in support of impacted communities as quickly as possible.
- 3. Coordinate travel, lodging and meals for State EOC staff as needed.

Human Services


1. Execute plans for mass care and sheltering of evacuees, affected persons, pets and commercial animals.







Weather



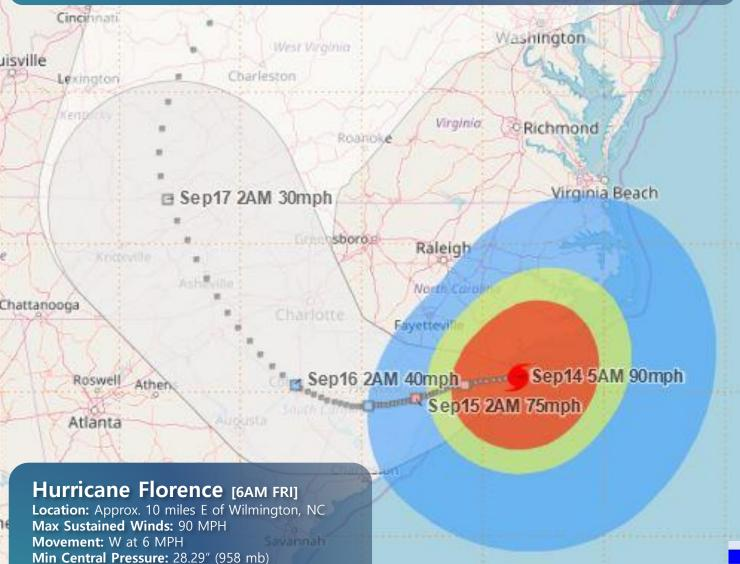




HURRICANE FLORENCE

September 14, 2018 – 5AM





Wind Speed

≥ 34 kt / 39 mph ≥ 50 kt / 58 mph Tropical Storm Strong Tropical Storm

mph ≥ 64 kt / 74 mph I Storm Hurricane

STORM SURGE WARNING

September 14, 2018 – 5AM



Durham Rocky Mount Raleigh

ry et teville

Storm surge is not just an ocean-front phenomenon.
Surge impacts can occur away from the coast, especially along/near any tidally connected streams, creeks, rivers, waterways, and bays.

Jacksonvill

Wilm noton

Potential Storm Surge Amounts:

Beach

Pamisco

Sound

4-6' South of Cape Fear

7-11'+ Cape Fear - Cape Lookout and along the Neuse, Pamlico, Pungo, & Bay Rivers

6-9' Cape Lookout - Ocracoke Inlet

4-6' Ocracoke Inlet – Salvo

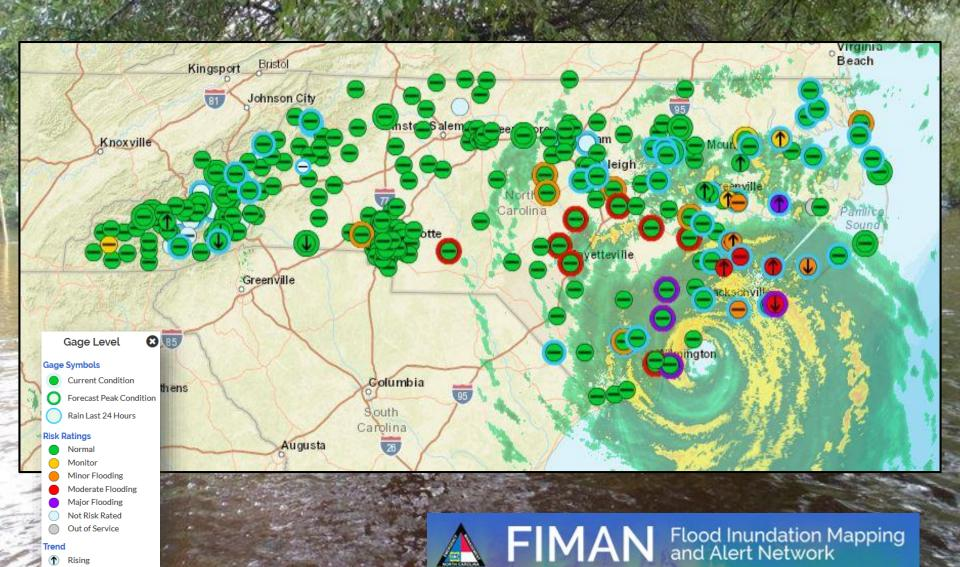
2-4' North of Salvo

RIVER FLOOD OUTLOOK

September 14, 2018 – 5AM

Rising Falling Constant





FLASH FLOODING POTENTIAL

September 14, 2018 – 5AM

NOAA/NWS/NCEP/WPC



High Risk Days are Rare, Dangerous, Significant, and Impactful





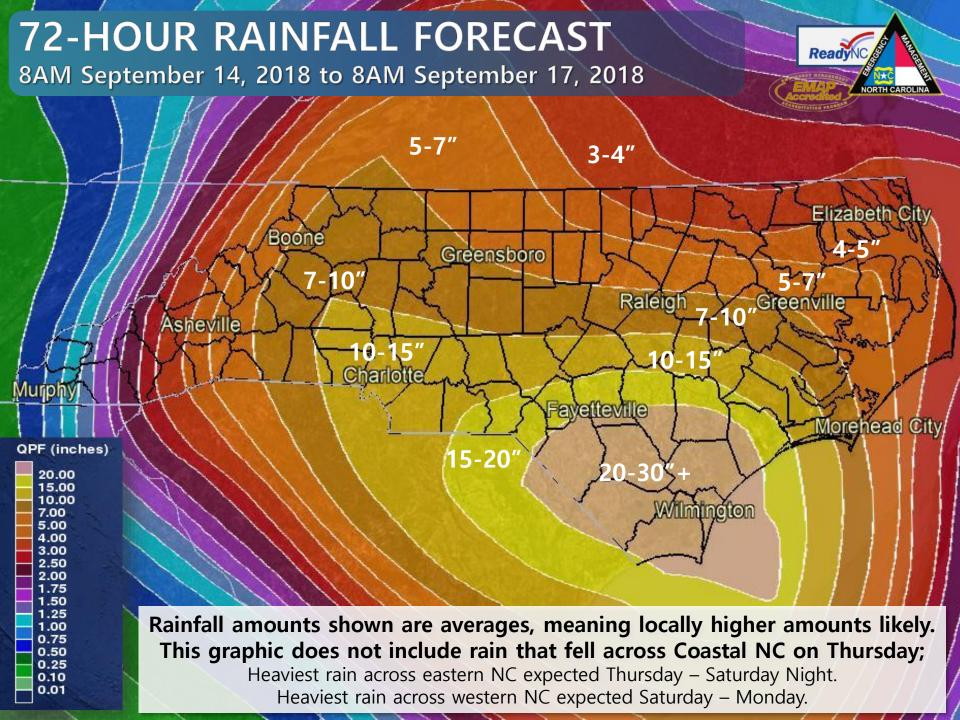


Friday

Saturday

Sunday

5%: Marginal	20%: Moderate
10%: Slight	50%: High



CURRENT WATCHES/WARNINGS

September 14, 2018 – 5AM

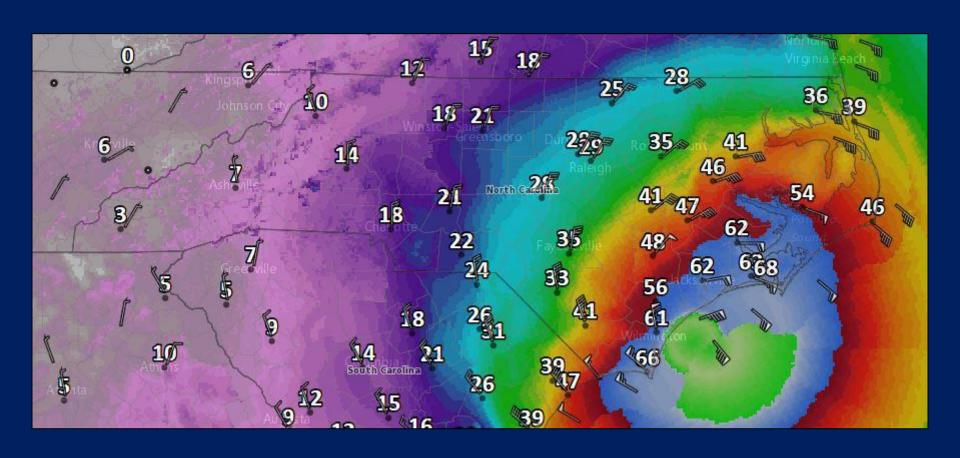




Much of the state is under a Flash Flood Watch, with Flash Flood Warnings in effect for much of Coastal NC

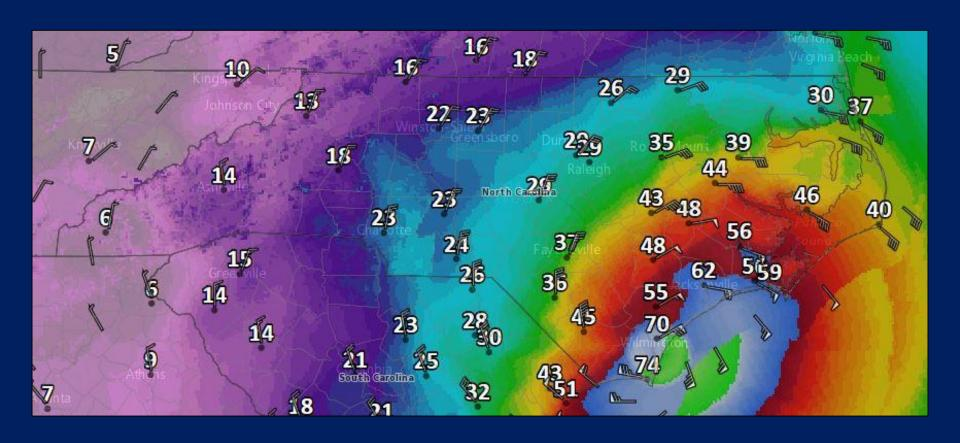
Forecast for 7AM September 14





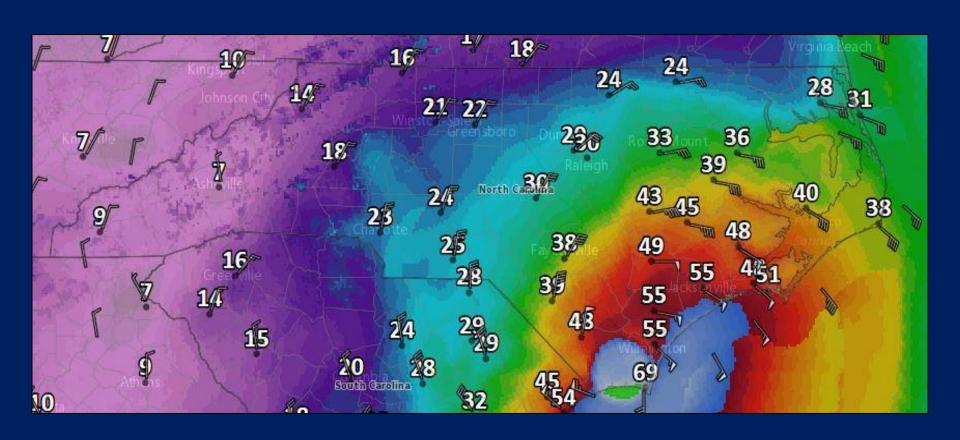
Forecast for 12PM September 14





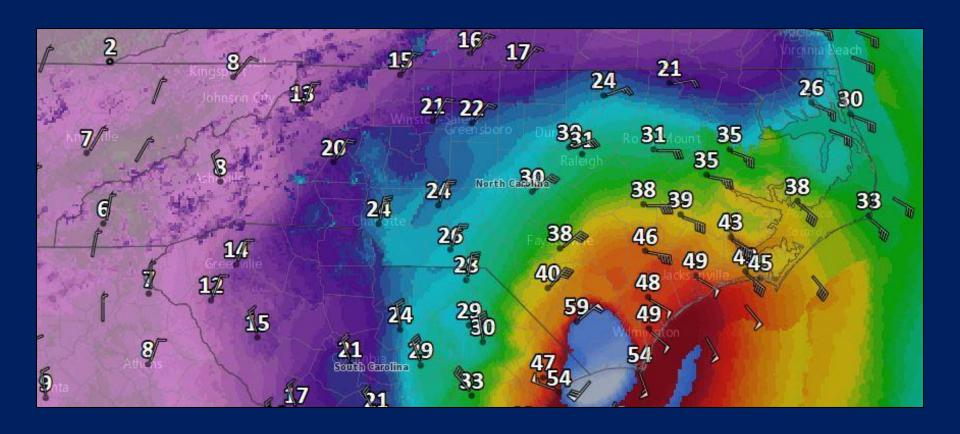
Forecast for 5PM September 14





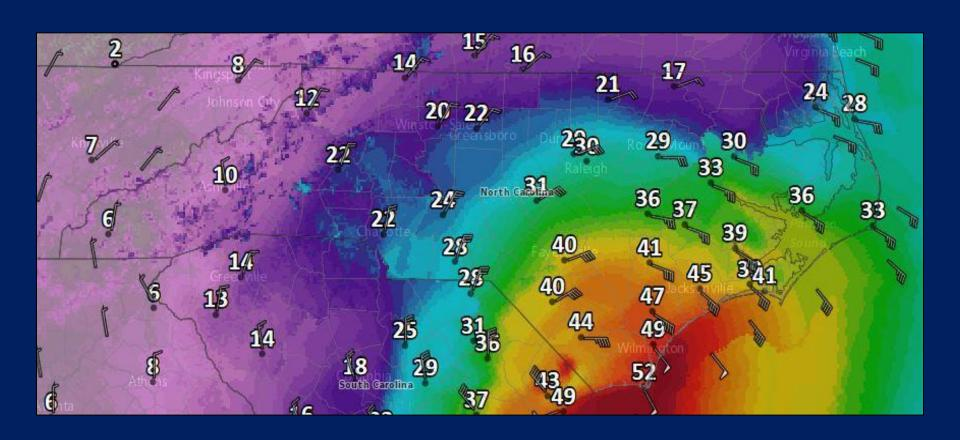
Forecast for 10PM September 14





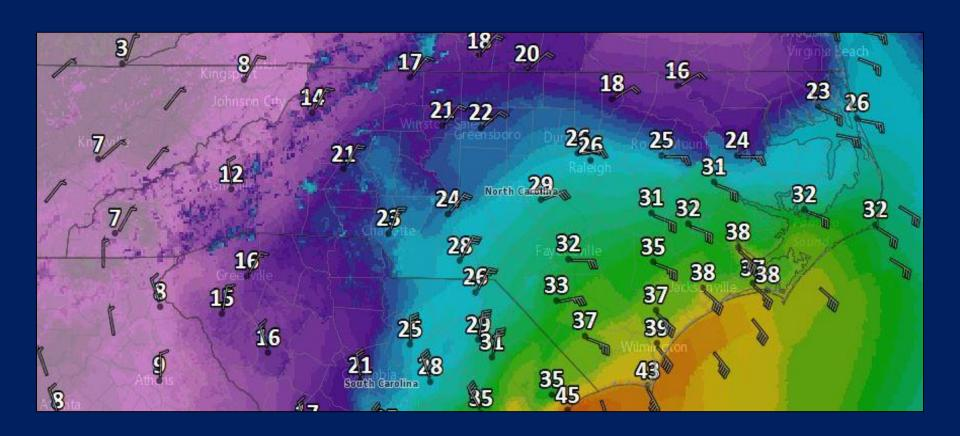
Forecast for 3AM September 15





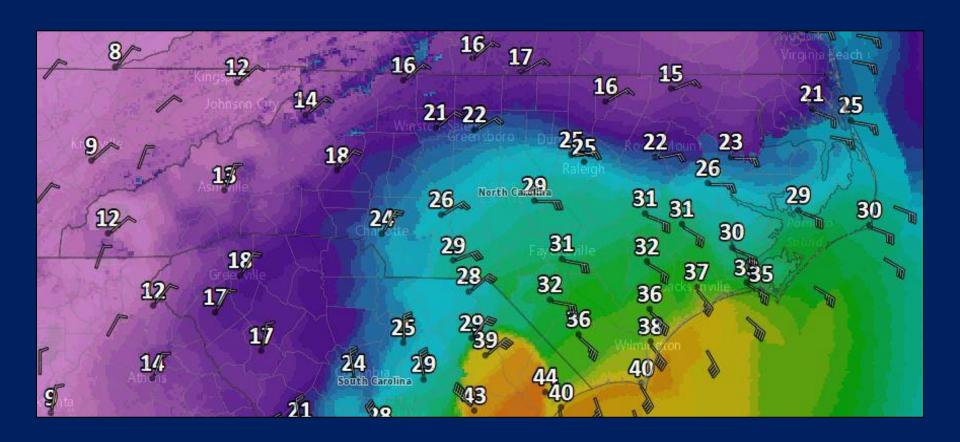
Forecast for 8AM September 15





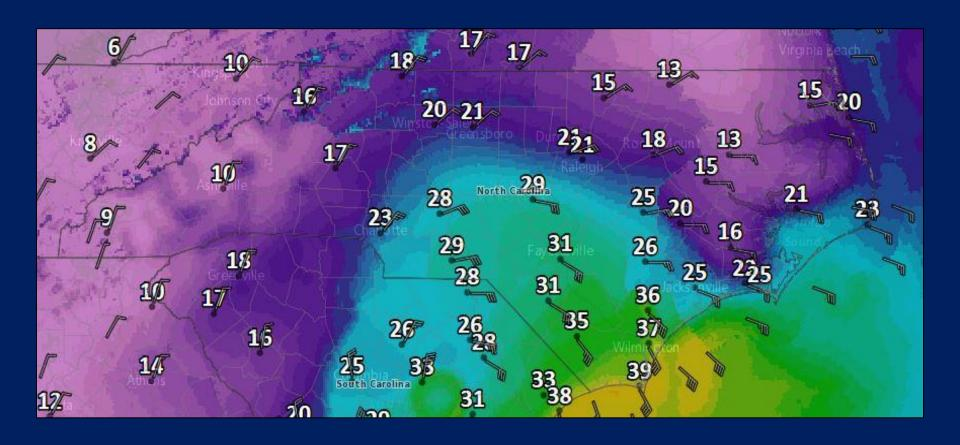
Forecast for 1PM September 15





Forecast for 8PM September 15

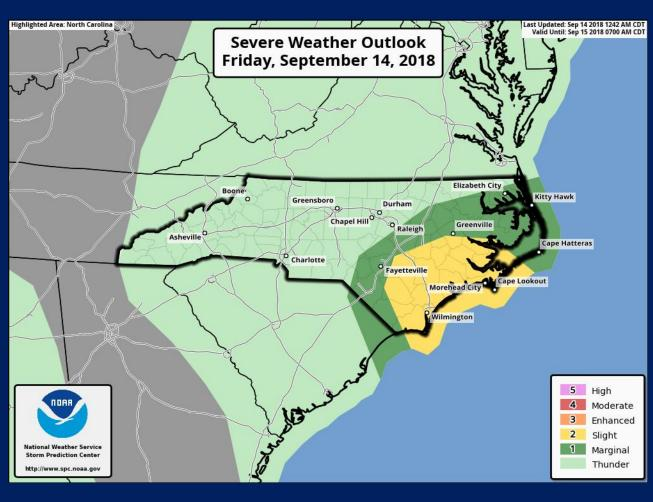




FRIDAY'S SEVERE STORM THREAT

STORM PREDICTION CENTER (VALID 8AM 9/14/18 - 8AM 9/15/18)





THUNDERSTORMS (no label)

No severe* thunderstorms expected

Lightning/flooding threats exist with all thunderstorms

1 - MARGINAL (MRGL)

Isolated severe thunderstorms possible

Limited in duration and/or coverage and/or intensity 2 - SLIGHT (SLGT)

Scattered severe storms possible

Short-lived and/or not widespread, isolated intense storms possible



Winds to 40 mph Small hail

Winds 40-60 mphHail up to 1"

Low tornado risk

One or two tornadoe
 Reports of strong

Reports of strong winds/wind damage

Hail ~1", isolated 2"

3 - ENHANCED (ENH)

Numerous severe storms possible

More persistent and/or widespread, a few intense 4 - MODERATE (MDT)

Widespread severe storms likely

Long-lived, widespread and intense 5 - HIGH (HIGH)

Widespread severe storms expected

Long-lived, very widespread and particularly intense



· A few tornadoes

 Several reports of wind damage

Damaging hail, 1 - 2" • Destructive hail, 2" +



loes wind

Tornado outbreak
 Derecho

Tornadoes in tropical systems are typically weak and short-lived, but often do not offer much warning time.



HURRICANE FLORENCE

SEPTEMBER 14, 2018 – 5AM




Key Takeaways:

- "It cannot be emphasized enough that the most serious hazard associated with slow-moving Florence is extremely heavy rainfall, which will cause disastrous flooding that will be spreading inland through the weekend." - NHC
- Rain:
 - SE Coastal NC: An additional 20-25" (Isolated storm totals of 30-40")
 - Remainder of NC: 5-10"; isolated totals to 15"
- **Storm Surge (occurring and will continue):**
 - Cape Fear Cape Lookout (Pamlico, Neuse, Pungo, Bay Rivers): 7-11'+
 - Cape Lookout Ocracoke Inlet: 6-9'
 - South of Cape Fear and Ocracoke Inlet Salvo: 4-6'
 - Salvo Duck: 2-4'
- Wind:
 - Hurricane-force winds are expected across portions of Coastal NC today
 - Tropical Storm-force winds are possible across much of the state through Sat



Situation Report







County Impacts

State of Emergency (75 of 100 counties):

- 33 in Eastern Branch
- 31 in Central Branch
- 11 in Western Branch

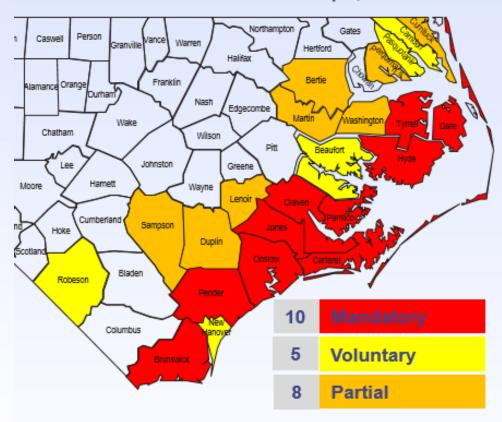
School Closings: 65 Districts closed Friday





Evacuations

Evacuations As of: 13 Sept, 5:30 PM



Executive Order #54 – Mandatory Evacuation for all islands in North Carolina







Shelters

Shelters opened: 157

Pet Friendly: 29

Residents: 19,280 Capacity: 49,280

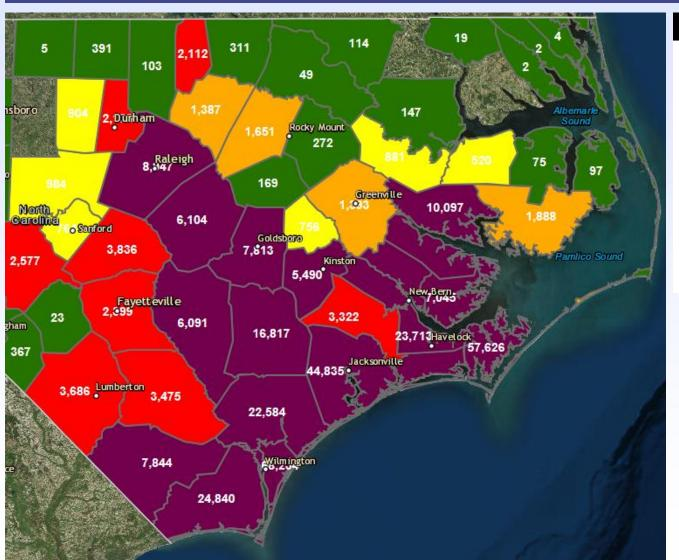
National Guard


2,800 soldiers activated and deployed across the state.





Power Outages





Total Outages:

Duke: 206,814 Dominion: 2,107 Co-Ops: 131,343

Total: 340,264







Overall SERT Response

Location/Resource	Status	Level
State EOC	Activated	1
Business EOC	Activated	Υ
Recovery EOC	Activated	Υ
Joint Information Center	Activated	Υ
RCC East	Activated	Υ
RCC Central	Activated	Υ
RCC West	Activated	Υ
EMAC	Activated	Υ

Federal	Activated
FEMA IMAT	Υ
FEMA Liaison Officer	Υ
FEMA Incident Support Base	Υ
FCO	Υ

Federal Declaration		
9/10/2018 - FEMA-3401-EM		

Date	Executive Orders
9/7/2018	#51 - State of Emergency Declaration
9/7/2018	#52 - Temporary Suspension of Motor Vehicle Regulations
9/10/2018	#53 – Fuel Transportation Waiver
9/11/2018	#54 – Mandatory Evacuation for Coastal Islands







Around the Room

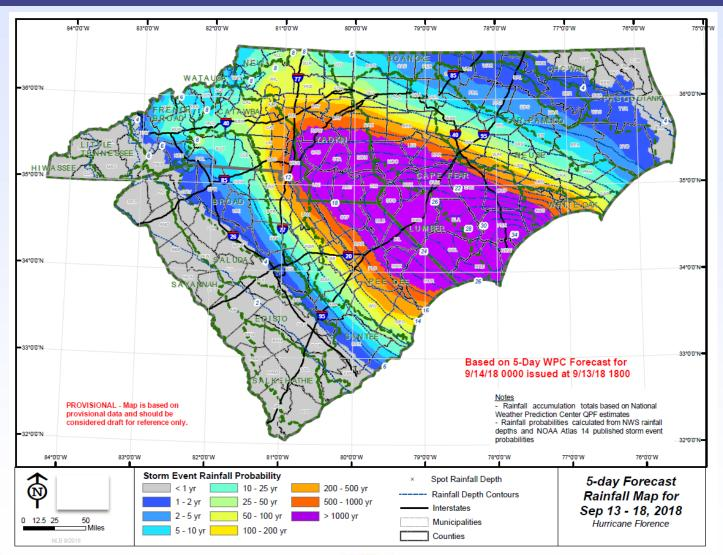
- Operations
- Logistics
- Recovery
- Risk Management
- Resiliency
- Administration/Finance
- Joint Information Center
- Business EOC
- FEMA







5-Day Rainfall









Around the Room

- Operations
- Logistics
- Recovery
- Risk Management
- Resiliency
- Administration/Finance
- Joint Information Center
- Business EOC
- FEMA







SERT Leader Guidance

- 1. Respond to Resource Requests w/in 30 Minutes.
- 2. Share Information.
- 3.Let Us Know if You See a Gap in the Response.
- 4. Have Faith in the Team!





North Carolina State Emergency Operations Center



Hurricane Florence

Friday 14, September 2018 – 0700





